

# PREPARATION OF RISK MAPS

#### Introduction

This document addresses the risk maps that resulted from the experience carried out in the emergency preparedness project in Peru. The methodology will have to be revised according to other more comprehensive risk reduction experiences and strategies that are being implemented institutionally but that lack instruments such as the one described here.

# Conceptual Approach

#### Risk

Risk is defined as the probability that people may suffer injuries or damages because of a disaster.

Risk may be calculated, based on three elements:
a) the frequency and severity of a threat, b) the vulnerability, and c) capacity of people, communities and institutions to respond to such a threat and recover from its impact.

Therefore, the greater the risk, the greater the vulnerability of a community and the lower its response and recovery capacity.

#### Risk map


The purpose of a risk map is to identify and classify areas, taking into account the probable damages that could occur as a result of a disaster.

#### What is a threat?

A threat is defined as the probability that a potentially destructive or damaging phenomenon or event may occur (earthquakes, "huaycos," floods, landslides, tsunamis, droughts, wars, epidemics), and impact on determined vulnerability conditions.

#### What is vulnerability?

Vulnerability is defined as the characteristics of individuals, groups, or societies that determine its degree of exposition to a threat or risk. Key characteristics include class, ethnicity, gender, disability, age, and condition.



Risk map prepared by a member of the community

The groups that are especially vulnerable are those for whom it is difficult to survive and to rebuild housing following a disaster.



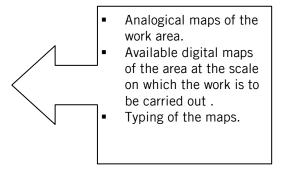
Practical Action, The Schumacher Centre, Bourton on Dunsmore, Rugby, Warwickshire, CV23 9QZ, UK T +44 (0)1926 634400 | F +44 (0)1926 634401 | E infoserv@practicalaction.org.uk | W www.practicalaction.org

**Practical Action** Risk mapping

# Outline for the preparation of risk maps by using geographic information systems

## How are threat maps prepared?

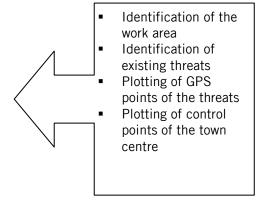
#### 1. Initial inputs





Actions that may raise our vulnerability

#### 2. Field trip

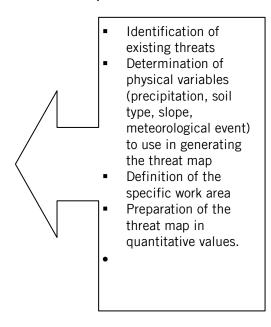








### 3. Preparation of threat maps





Risk mapping Practical Action

#### 4. Analysis of the threat map

The threat map obtained in the previous step is made up of numbers that need to be reclassified to assign them qualitative values.

For example, the following table displays the numbers obtained in the threat map.

Quantitative Value	Qualitative Value
1	Low
2	Medium
3	High
4	Very high

Low: Expresses minimal values and does not constitute a potential threat Medium: Expresses intermediate values and could constitute a potential threat

**High:** Expresses high values and constitutes a threat

**Very high:** Expresses very high values and constitutes an extreme threat

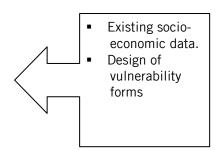
#### For example

A community which is located on a steep slope and receives a lot of precipitation in the summer months is considered at a value of 4, whereas the same community in a slightly flat area, but also receiving precipitation is considered at a value of 1.

5. Validation of the landslide map in workshop and preparation of the final version.

# How are vulnerability maps prepared?

#### 1. Initial inputs





Risk mapping Practical Action

	N Y DESCRIPC	IÓN GENERAL	Código				Fecha		
Localidad Barrio/Sect Nombre del Propietario Dirección					GPS Mapa	Coordin X: Y:   Familias p	ados: UTM / Grados or Habitado meses de		
nombre del Alupietano bilecciun					<b></b>		vivienda	1234567891011	
B. CARACTER	USTICAS GENE	ERALES DE LA VI	VIEN DA						
1. UBICACIÓN				2. TERRENO			3. TENENCIA DE LA VIVIENDA		
		VACIONES		Area Total			Propia		
Zona plana				Area Construida			Alguitada	<u> </u>	
•							'		
Zona baja				Area Libre			Otros (explica)		
Pendiente			$\dashv$				4	. OTROS AMBIENTES	
Ladera							1)		
Lauera							-  ''		
Otros						1	2)		
C. TIPO DE CO	NSTRUCCION	I DE LA VIVIENDA							
Numero de piso		·	LENTO	3. PISO			тесно	5. DRENAJE	
Numero de piso	os de la vivienda	·		3. PISO			guas: #/mo	5. DRENAJE  Zanja (Cunetas)	
Numero de piso	os de la vivienda REDES	2. CIM	IENTO	_		dos a	guas: #/mo	Zanja (Cunetas) Techo Amplio /	
Numero de piso 1. PA Tapial Adobe	os de la vivienda REDES Quincha Madera	2. CIM Cemento Tapial / Adı	IENTO	Tierra  Cemento		dos a Calamin Teja	guas; si /mo a	Zanja (Cunetas)  Techo Amplio / Dos Aguas	
Numero de piso 1. PA Tapial Adobe	os de la vivienda REDES Quincha	2. CIM	IENTO	Tierra		dos a Calamin	guas; si /mo a	Zanja (Cunetas) Techo Amplio /	
Numero de piso 1. PA	os de la vivienda REDES Quincha Madera	2. CIM Cemento Tapial / Adı	IENTO	Tierra  Cemento		dos a Calamin Teja	guas; si /mo a	Zanja (Cunetas)  Techo Amplio / Dos Aguas	
Numero de piso  1. PA  Tapial  Adobe  Ladrillo	os de la vivienda REDES Quincha Madera Cañabrava	2. CIM Cemento Tapial / Adi Piedras Otro	IENTO	Tierra  Cemento  Teja  Otros	CÓ DIGO	dos a Calamin Teja Aligerad	guas: si /me a	Zanja (Cunetas) Techo Amplio / Dos Aguas Otro Observaciones	
Numero de pisc  1. PA  Tapial  Adobe  Ladrillo  Bloquetas  6. ANTIGÜED  Menos de	os de la vivienda REDES Quincha Madera Cañabrava Otros	2. CIM Cemento Tapial / Adi	IENTO	Tierra  Cemento  Teja  Otros	CÓDIGO	dos a Calamin Teja Aligerad	guas: si /mo a	Zanja (Cunetas) Techo Amplio / Dos Aguas Otro Observaciones	
Numero de piso  1. PA  Tapial  Adobe  Ladrillo  Bloquetas  6. ANTIGÜED  Menos de 6 años 6 5 a 10	guincha Madera Cañabrava Otros  7. Mi Asiste	2. CIM Cemento Tapial / Adi Piedras Otro	IENTO	Tierra  Cemento  Teja  Otros  3.  Siguió códi	có Dieo	dos a Calamin Teja Aligerad	guas: si /mo a	Zanja (Cunetæ) Techo Amplio / Dos Aguas Otro Observaciones  IADO DE CONSTRUCCIÓ!	
Numero de piso  1. PA  Tapial  Adobe  Ladrillo  Bloquetas  6. ANTIGÜED  Menos de 5 años 6 a 10 años	ges de la vivienda REDES Quincha Madera Cañabrava Otros  AD 7. Mr Asiste Hecho	2. CIM Cemento Taplat / Adi Piedras Otro  DDO DE CONSTR nota de Ingeniero por profesionales	IENTO	Tierra Cemento Teja Otros  S. Siguió códi, nacional Alterado de	CÓDIGO GO spués	dos a Calamin Teja Aligerad	guas: si / <sub>no</sub> a lo  9. ES Alto Doterrio	Zanja (Cunetæ) Techo Amplio / Dos Aguas Otro Observaciones  TADO DE CONSTRUCCIÓ Paterioro	
Numero de piso  1. PA  Tapial  Adobe  Ladrillo  Bloquetas  6. ANTIGÜED  Menos de 5 años 5 a 10 años 11 a 20	ges de la vivienda REDES Quincha Madera Cañabrava Otros  AD 7. Mr Asiste Hecho	2. CIM Cemento Tapial / Ade Piedras Otro  DDO DE CONSTR Incia de Ingeniero o por profesionales o por ustedes	IENTO	Tierra Cemento Teja Otros  Siguió códi nacional Alterado de No siguió o	CÓDIGO go spués	dos a Calamin Teja Aligerad	guas: si / <sub>ne</sub> a lo  9. ES Alto De	Zanja (Cunetas) Techo Amplio / Dos Aguas Otro Observaciones  TADO DE CONSTRUCCIÓN aterioro	
Numero de pisc  1. PA  Tapial  Adobe  Ladrillo  Bloquetas  6. ANTIGÜED  Menos de 5 años 6 a 10 años	os de la viviendo REDES  Quincha  Madera  Cañabrava  Otros  AD  7. Mil  Asiste  Hechch  Hechch  mismc	2. CIM Cemento Tapial / Ade Piedras Otro  DDO DE CONSTR Incia de Ingeniero o por profesionales o por ustedes	IENTO	Tierra Cemento Teja Otros  S. Siguió códi, nacional Alterado de	CÓDIGO GO spués	dos a Calamin Teja Aligerad	guas: si / <sub>ne</sub> a lo   9. ES Alto D.  Deteric Sin de	Zanja (Cunetas) Techo Amplio / Dos Aguas Otro Observaciones  TADO DE CONSTRUCCIÓN aterioro	

#### 2. Field trip



#### 3. Preparation of the vulnerability map

- Completion of the vulnerability forms.
- Preparation of a database.
- Preparation of the vulnerability map taking into consideration three aspects:
  - Accessibility to vehicles and transportation, telephone and radio communication.
  - Basic services in houses, such as electrical power, potable water, sewers, and construction materials of the houses (wood, thatch, tiles, and corrugated iron)
  - Capacity of local institutions (parishes, schools, municipalities, mothers' clubs, health stations, self-defence committees)
- Based on the vulnerability variables, the formula that associates these variables to a 1 to 4 value range is generated.



Risk mapping Practical Action

Quantitative Value	Qualitative Value
1	Low
2	Medium
3	High
4	Very high

Low: Expresses minimal values and does not constitute a potential threat Medium: Expresses intermediate values and could constitute a potential threat

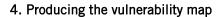
**High:** Expresses high values and constitutes a threat

**Very high:** Expresses very high values and constitutes an extreme threat

#### For example

One of the vulnerability variables is the difficult access to communities. Roads are unpaved and only four are suitable for motor vehicles, which gives those communities that only have unpaved unsuitable roads a value of 4.

Another community located in a slightly flat area and also receiving precipitation is considered at a value of 1.



#### What are risk maps used for?

- Risk maps allow the identification of the location of the risks and threats.
- They offer authorities and organisations ideas, shared with the community and experts, to make decisions and know what the existing dangers and threats are.
- All local stakeholders take part, analyse, and allow us to understand their perception of the situations.
- Maps allow registering historical events that have negatively affected the community.
- They help to prepare for emergencies.

For more information:

Practical Action Latin America

Disaster Prevention and Local Governability Programme

Av. Jorge Chavez 275 - Miraflores. Lima

Perú

Tel: (01) 447-5127 / 4467324/ 2429714

**Practical Action** 

The Schumacher Centre

Bourton-on-Dunsmore

Rugby, Warwickshire, CV23 9QZ

United Kingdom

Tel: +44 (0)1926 634400 Fax: +44 (0)1926 634401

E-mail: inforserv@practicalaction.org.uk

Website: http://practicalaction.org/practicalanswers/

Practical Action is a development charity with a difference. We know the simplest ideas can have the most profound, life-changing effect on poor people across the world. For over 40 years, we have been working closely with some of the world's poorest people - using simple technology to fight poverty and transform their lives for the better. We currently work in 15 countries in Africa, South Asia and Latin America.



